

# Third High Level on UN-GGIM

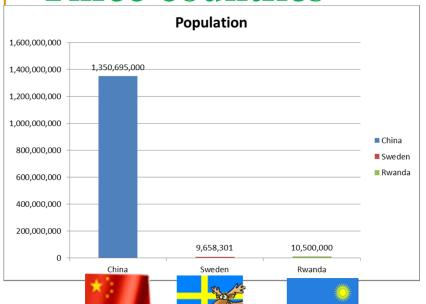
### Sustainable Land Administration and Management

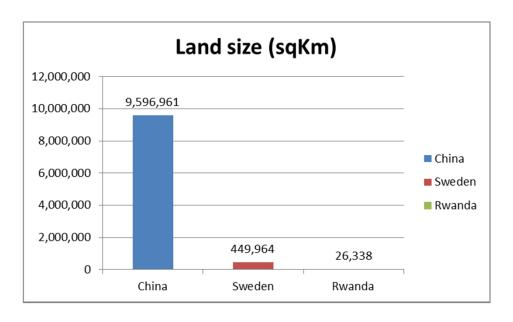
Eng. Didier G. Sagashya
Deputy Director General
In charge of Lands and Mapping
Rwanda Natural Resources Authority

23<sup>rd</sup> October 2014

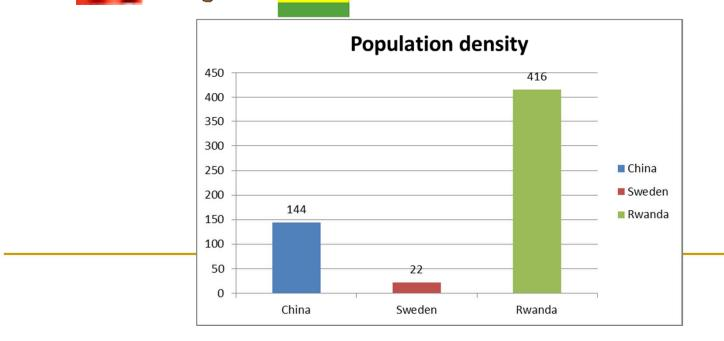


### Three countries

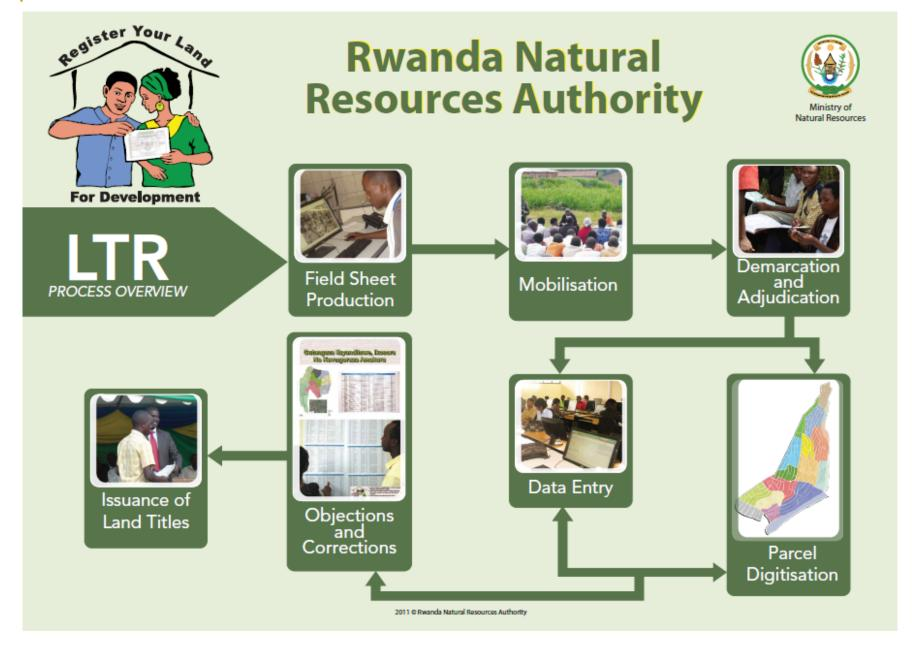





2



# Systematic Land Registration






# Field Sheet preparation – by Cell



### Demarcation and ...

Para-Surveyors, Adjudication Committee and neighbours







# Map digitisation



### Achievements (June 2009 – September 2014)

- All land parcels are demarcated = 10.3 millions parcels demarcated
- Less than 1% (11,840) disputed parcels registered (80% of those conflicts are intra-family related)
- **8.4 million titles** approved and Printed for issuance
- 6.5million Titlescollected by owners

#### GOVERNMENT OF RWANDA



Ministry of Lands, Environment, Forestry, Water and Mines



















### Extract of Cadastral Plan

### **ANNEX to Certificate of Registration of Emphyteutic Lease Title**

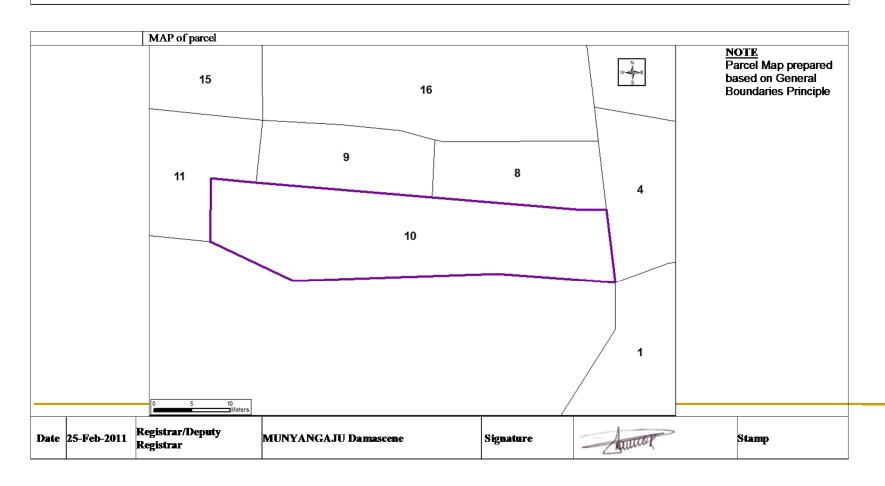
Page 3 of 3

#### **EXTRACT CADASTRAL PLAN**


UPI

4/04/11/03/10

PROVINCE NORTHERN DISTRICT BURERA SECTOR KIVUYE CELL MURWA



### 1st Land Administration System Manual

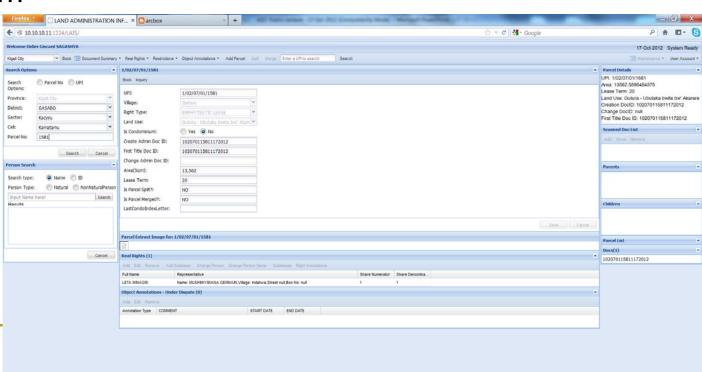


- Procedures for land transactions and registration
- Forms for any type of request
- Requirements for any type of transaction
- Person responsible

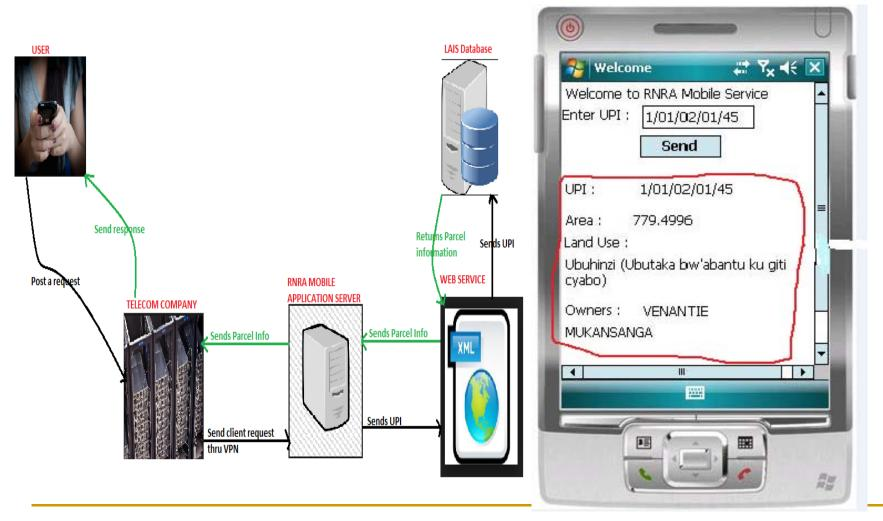
NB: Second Edition to be released this month

### Land Administration Information System

- Electronic land registry and maintenance system (Update of parcel, person and land right information)
- Connected all 30 Districts
- Linked to all bank through e-MRS
- Being connected to Kigali City Construction Permitting system



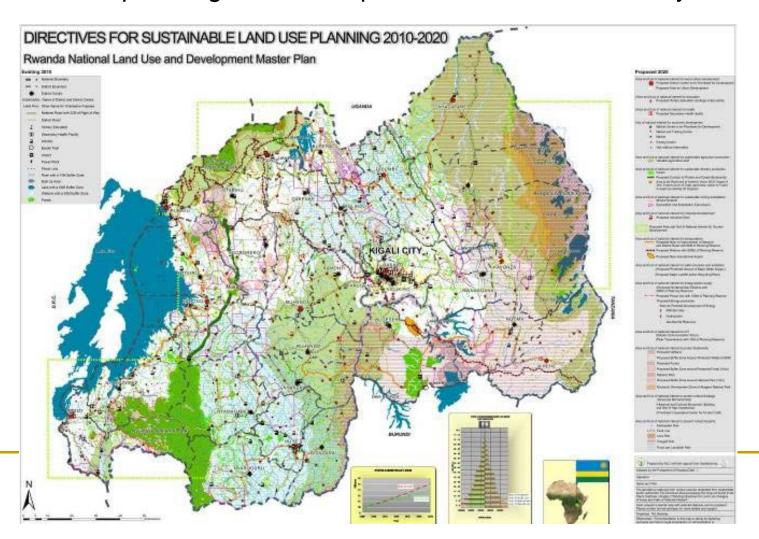
# Now developing a mobile application to check owner information and size of plot



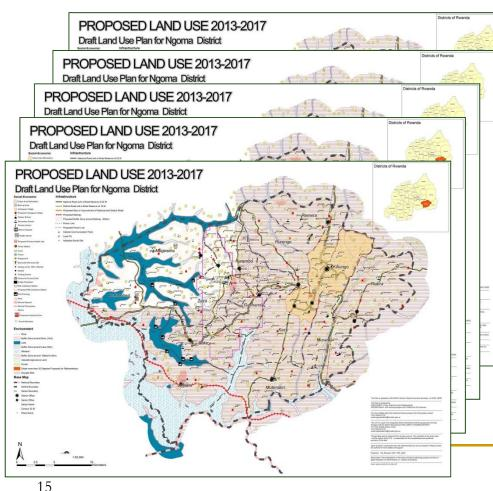
<u>With Rwanda Online</u>: Now developing online application for transfer of land and sub-division

### National Land Use Master Plan

- National Land Use and Development Master Plan approved by Cabinet on 19<sup>th</sup> January 2011
- Land use planning and development Law Gazetted in July 2012

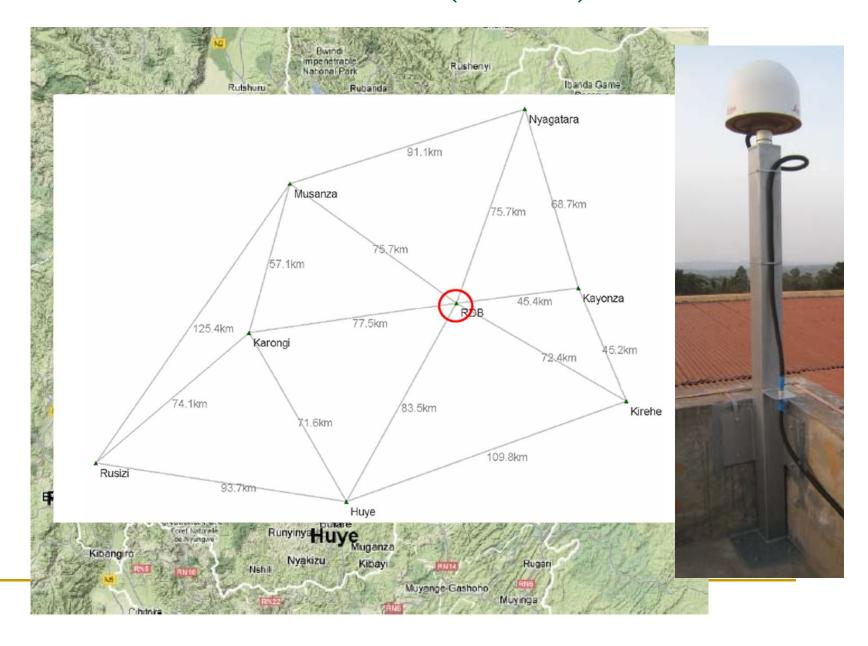


### **All Districts with Land** Use Plan- the first of its kind in Rwanda

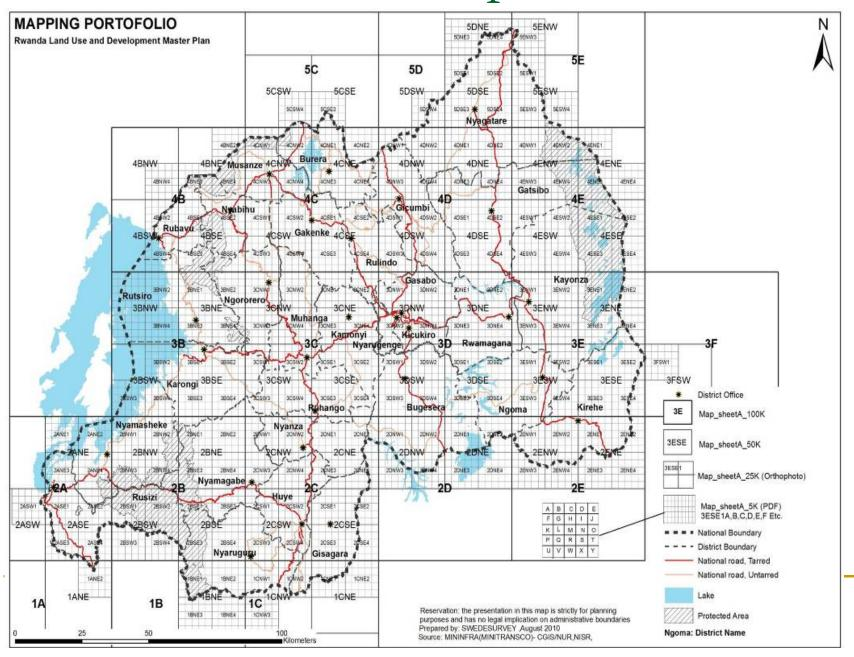




### CORS – Geodetic Reference Network (8stations)



# Rwanda New Basemap



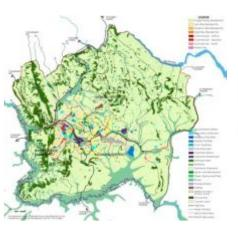
# Kigali City Plan over 40 years

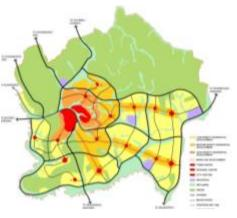
EXISTING
LAND USE
in
CITY of KIGALI

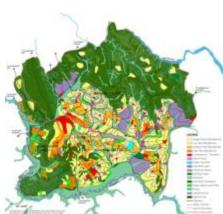
CONCEPT
OPTION
for
CITY of KIGALI

STRUCTURE
PLAN
for
CITY of KIGALI

ZONING
PLAN
for
CITY of KIGALI







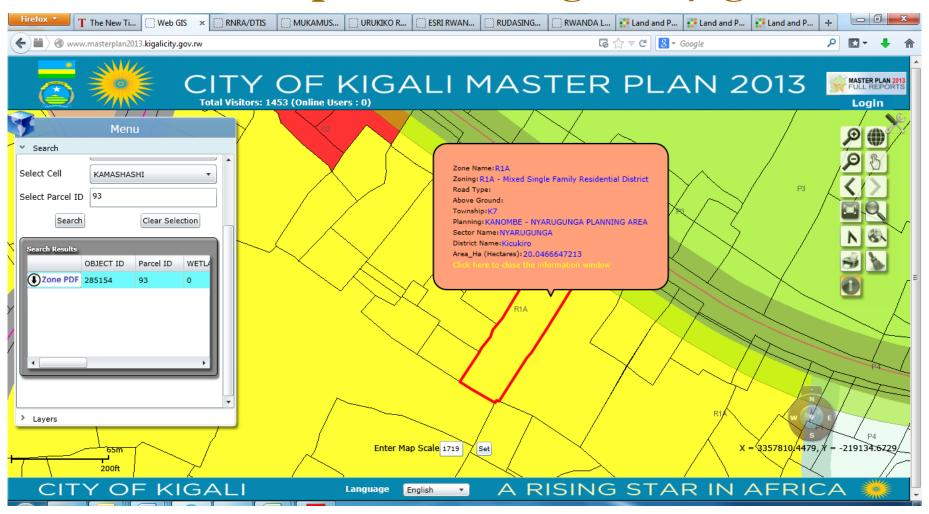


### Land Administration and Land Use:

### www.masterplan2013.kigalicity.gov.rw

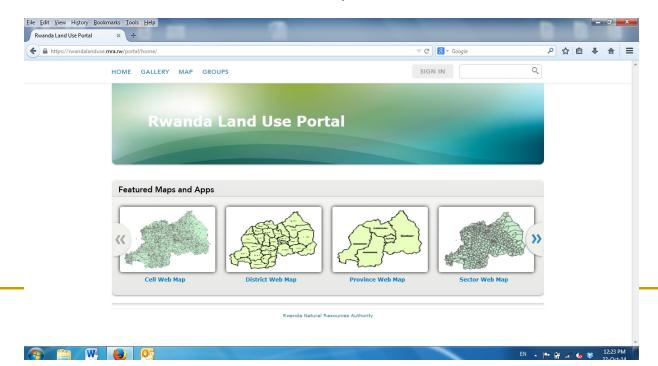


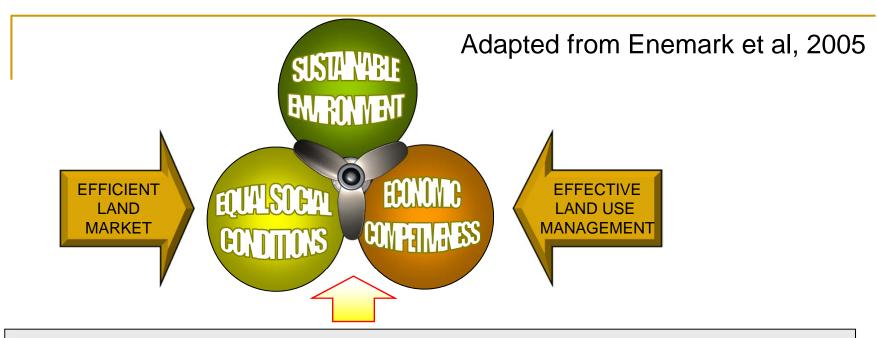
# Land Administration and Land Use: www.masterplan2013.kigalicity.gov.rw

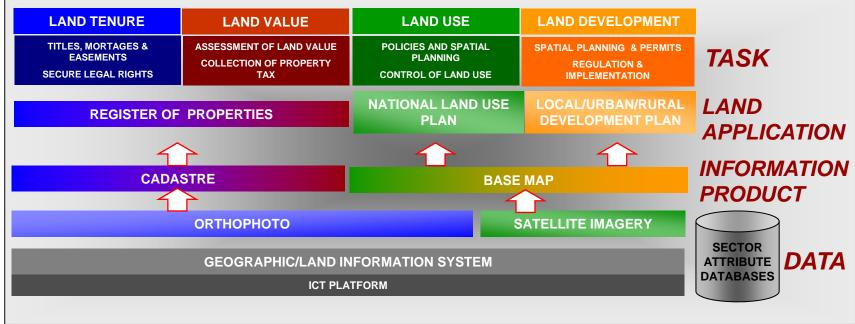


### National Spatial Data Infrastructure

- Inventory of all spatial data
- Creating standards and metadata for all spatial data
- Creation a portal to easy access and exchange/sharing of spatial data (Geonode data portal)
- Development of a Land Use Interactive portal (<u>www.rwandalanduse.rnra.rw</u>)

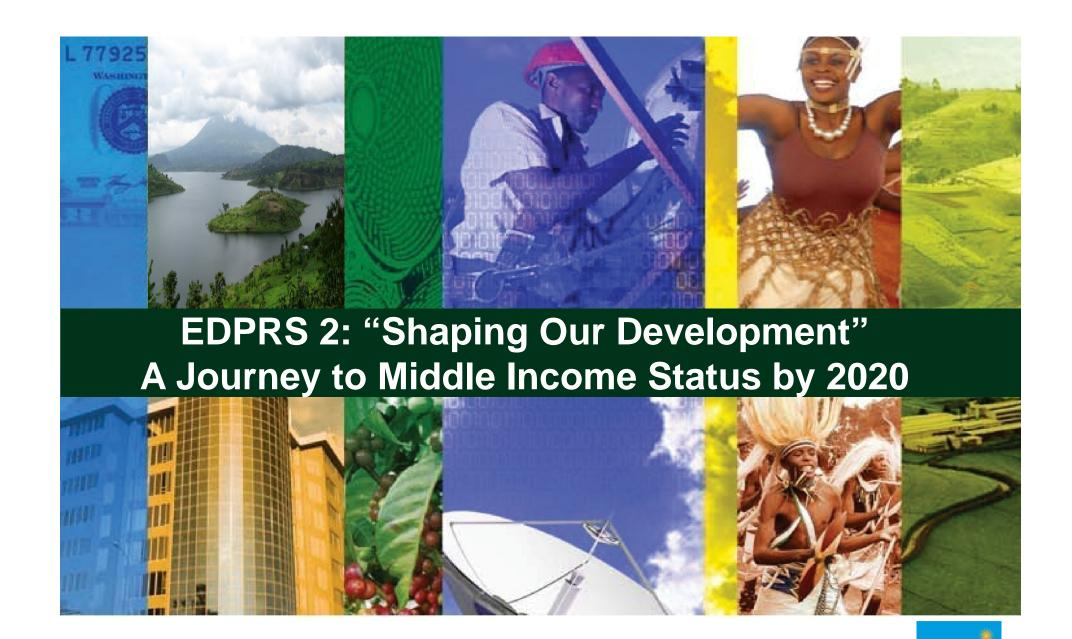






# WB Doing Business Report 2014

- General ranking: Rwanda is number 32
- Registering Property
  - Worldwide ranking: Rwanda is number 8 after Georgia (1), New Zealand (2), Belarus (3), United Arab Emirate (4), Armenia (5), Lithuania (6) and Danemark (7)
  - Africa ranking: Rwanda is number 1
  - It takes on average 12 days to transfer land in Rwanda.



### Ideas to take ....

- Political will for Geospatial information, land administration/registration
  - Policies
  - Laws
  - Institutions
- Use of un-conventional methods
- Knowing who owns what and what to do where is important for sustainable cities and human resettlements
  - Collecting tax
  - Protect environment
  - Enforcement of rational land use
  - Land registry maintenance

For more information: <a href="http://www.rnra.rw/">http://www.rnra.rw/</a>

Twitter: @Lands\_Rwanda

Email: <u>didier.sagashya@rnra.rw</u>

SDG: Sustainable Development Goals

SDG: Sagashya Didier Giscard

# THANK YOU VERY MUCH!! 谢谢